Plot 5 Northwest Elevation

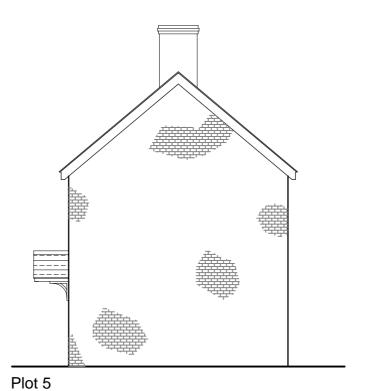
Southeast Elevation

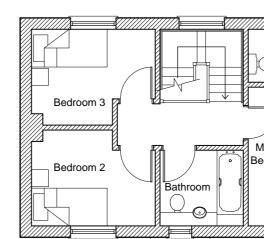


Plot 5 Northeast Elevation

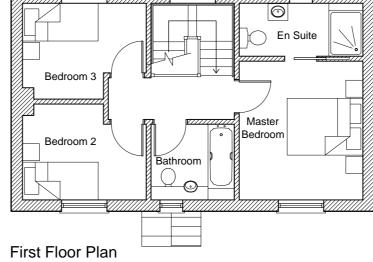
Plot 5

Southwest Elevation



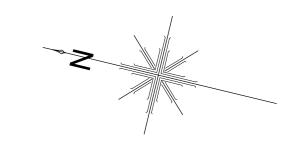


Ground Floor Plan Plot 5



REVISIONS

A - 09.10.16 - Scale Bar Revised B - 13.10.16 - Revised to suit planning comments



METRES					
0	2	4	1 (	6	8 10

This drawing should be printed at A2 size in order to be read at 1:100 as indicated Check scale bar to confirm printed scale before using any scale rule.

